API NUMBER: 017 25749

OIL & GAS CONSERVATION DIVISION P.O. BOX 52000 OKLAHOMA CITY, OK 73152-2000 (Rule 165:10-3-1)

Approval Date: 12/27/2021 Expiration Date: 06/27/2023

Horizontal Hole Oil & Gas

PERMIT TO DRILL

OKLAHOMA CORPORATION COMMISSION

WELL LOCATION: Section: 15 Township: 12N Range: 7W County:	CANADIAN	
SPOT LOCATION: SE SE NW SW FEET FROM QUARTER: FROM SOUTH	FROM WEST	
SECTION LINES: 1527	1125	
Lease Name: ROSEWOOD 16-12N-7W Well No: 4MH	Well will be 1125 feet from nearest unit or lease boundary.	
Operator Name: PALOMA OPERATING CO INC Telephone: 713650	8509 OTC/OCC Number: 23932 0	
PALOMA OPERATING CO INC	ETTA L. GOUCHER	
1100 LOUISANA ST STE 5100	1817 SOUTH SHEPARD	
HOUSTON, TX 77002-5220	EL RENO OK 73036	
Formation(s) (Permit Valid for Listed Formations Only):		
Name Code Depth	7	
1 MISSISSIPPIAN 359MSSP 9100		
Spacing Orders: 660608 Location Exception Order	ers: No Exceptions Increased Density Orders: No Density	
Pending CD Numbers: 202102840 Working interest own	ners' notified: *** Special Orders: No Special	
202102841		
Total Depth: 17000 Ground Elevation: 1357 Surface Casing	: 500 Depth to base of Treatable Water-Bearing FM: 390	
Under Federal Jurisdiction: No	Approved Method for disposal of Drilling Fluids:	
Fresh Water Supply Well Drilled: No D. One time land application (REQUIRES PERMIT) PERMIT NO: 21-		
Surface Water used to Drill: No	H. (Other) SEE MEMO	
PIT 1 INFORMATION	Category of Pit: C	
Type of Pit System: CLOSED Closed System Means Steel Pits Liner not required for Category: C		
Type of Mud System: WATER BASED Pit Location is: NON HSA		
Chlorides Max: 5000 Average: 3000	Pit Location Formation: chickASHA	
Is depth to top of ground water greater than 10ft below base of pit? Y		
Within 1 mile of municipal water well? N		
Wellhead Protection Area? N		
Pit <u>is not</u> located in a Hydrologically Sensitive Area.		
PIT 2 INFORMATION	Category of Pit: C	
Type of Pit System: CLOSED Closed System Means Steel Pits	Liner not required for Category: C	
Type of Mud System: OIL BASED	Pit Location is: NON HSA	
Chlorides Max: 300000 Average: 200000	Pit Location Formation: CHICKASHA	
Is depth to top of ground water greater than 10ft below base of pit? Y		
Within 1 mile of municipal water well? N		
Wellhead Protection Area? N		
Pit <u>is not</u> located in a Hydrologically Sensitive Area.		

HORIZONTAL HOLE 1

Section: 16 Township: 12N Range: 7W Meridian: IM Total Length: 5000

County: CANADIAN Measured Total Depth: 17000

True Vertical Depth: 9600

Spot Location of End Point: NE NW NE NE

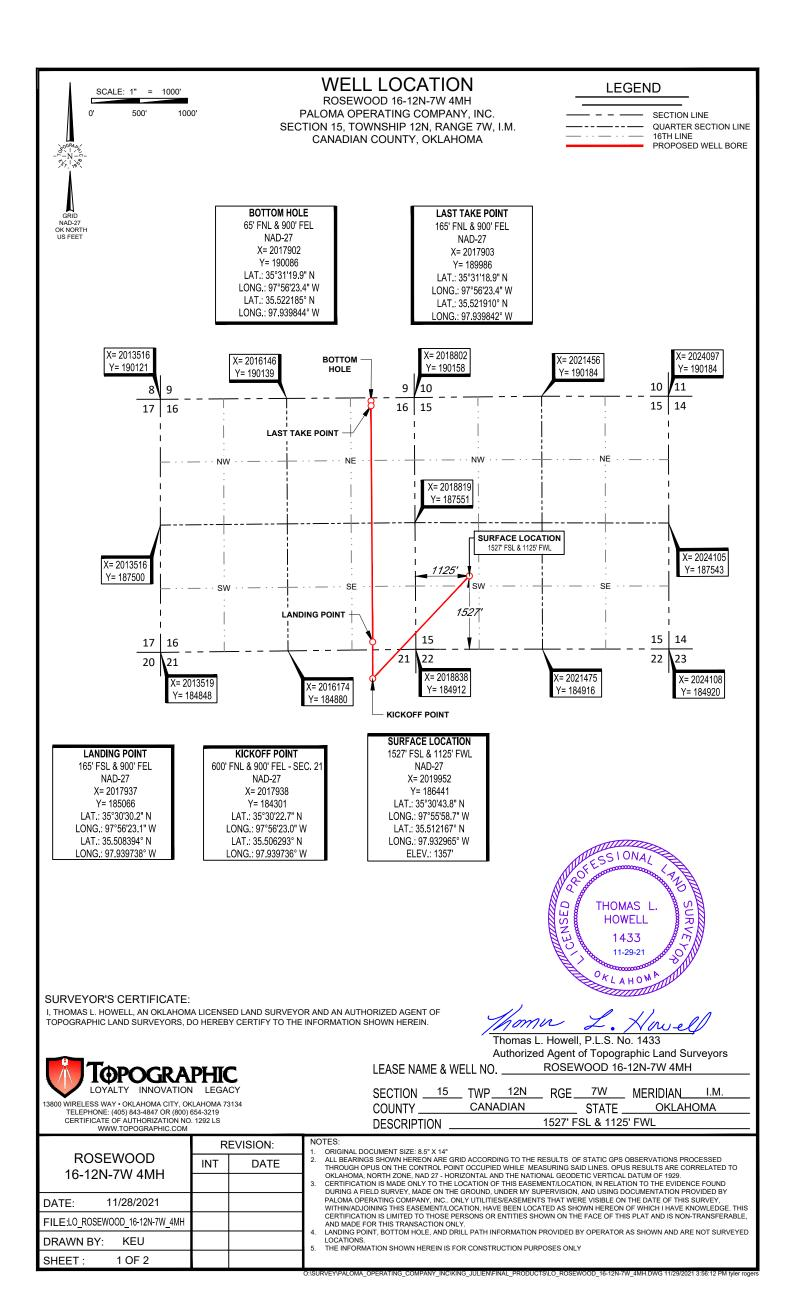
Feet From: NORTH

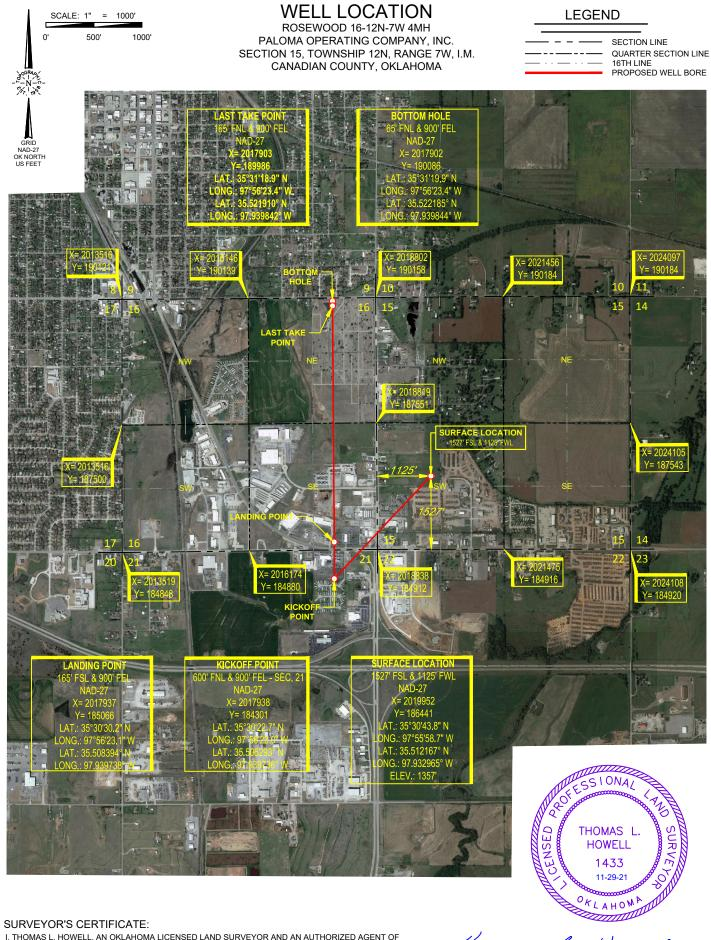
1/4 Section Line: 65

End Point Location from
Lease, Unit, or Property Line: 65

NOTES:

NOTES:	
Category	Description
HYDRAULIC FRACTURING	[12/20/2021 - GC2] - OCC 165:10-3-10 REQUIRES:
	1) NOTICE SHALL BE GIVEN AT LEAST 5 BUSINESS DAYS PRIOR TO COMMENCEMENT OF HYDRAULIC FRACTURING OPERATIONS ON A HORIZONTAL WELL TO OPERATORS PRODUCING WELLS WITHIN 1 MILE OF THE COMPLETION INTERVAL OF THE SUBJECT WELL. THE NOTICE TO SUCH OPERATORS SHALL CONTAIN THE INFORMATION IN FORM 6000NOO. IF THE HYDRAULIC FRACTURING OPERATIONS SCHEDULE CHANGES AFTER NOTICE HAS BEEN PROVIDED, RESULTING IN A DELAY OF OPERATIONS OF MORE THAN 5 DAYS FROM THE INITIAL NOTICE, NEW NOTICE IS REQUIRED TO BE GIVEN;
	2) NOTICE WILL BE GIVEN TO THE OCC CENTRAL OFFICE AND LOCAL DISTRICT OFFICES AT LEAST 48 HOURS PRIOR TO COMMENCEMENT OF HYDRAULIC FRACTURING OPERATIONS. FORM 6000NHF SHALL BE USED AND IS FOUND AT THIS LINK: OCCEWEB.COM/OG/OGFORMS.HTML; AND,
	3) THE CHEMICAL DISCLOSURE OF HYDRAULIC FRACTURING INGREDIENTS FOR ALL WELLS IS TO BE REPORTED TO FRACFOCUS WITHIN 60 DAYS AFTER THE CONCLUSION OF HYDRAULIC FRACTURING OPERATIONS, FOUND AT FRACFOCUS.ORG
MEMO	[12/20/2021 - GC2] - CLOSED SYSTEM=STEEL PITS (REQUIRED - SIX MILE CREEK), OBM RETURNED TO VENDOR, CUTTINGS PERMITTED PER DISTRICT
PENDING CD - 202102840	[12/27/2021 - GC2] - (E.O.) 16-12N-7W X660608 MSSP COMPL. INT. NCT 165' FSL, NCT 165' FNL, NCT 330' FEL PALOMA OPERATING CO., INC REC. 12/20/2021 (P. PORTER)
PENDING CD - 202102841	[12/27/2021 - GC2] - (E.O.) 16-12N-7W X660608 MSSP 1 WELL PALOMA OPERATING CO., LLC REC. 12/20/2021 (P. PORTER)
SPACING - 660608	[12/27/2021 - GC2] - (640)(HOR) 16-12N-7W EST MSSP, OTHERS COMPL. INT. (MSSP) NLT 660' FB (COEXIST SP. ORDER #141057 MSSP)





I, THOMAS L. HOWELL, AN OKLAHOMA LICENSED LAND SURVEYOR AND AN AUTHORIZED AGENT OF TOPOGRAPHIC LAND SURVEYORS, DO HEREBY CERTIFY TO THE INFORMATION SHOWN HEREIN.

Thomas L. Howell, P.L.S. No. 1433 Authorized Agent of Topographic Land Surveyors ROSEWOOD 16-12N-7W 4MH LEASE NAME & WELL NO.

SECTION 15 TWP 12N RGE_ . MERIDIAN_ CANADIAN STATE OKLAHOMA COUNTY 1527' FSL & 1125' FWL **DESCRIPTION**

LOTALIT MATOVATION	· LLO		
13800 WIRELESS WAY • OKLAHOMA CITY, OKLAHOMA 73134 TELEPHONE: (405) 843-4847 OR (800) 654-3219 CERTIFICATE OF AUTHORIZATION NO. 1292 LS WWW.TOPOGRAPHIC.COM			
ROSEWOOD 16-12N-7W 4MH	REVISION:		
	INT	DATE	2
			3
DATE: 11/28/2021			
FILE:LO_ROSEWOOD_16-12N-7W_4MH			
DRAWN BY: KEU			
SHEET: 2 OF 2	·		Ì

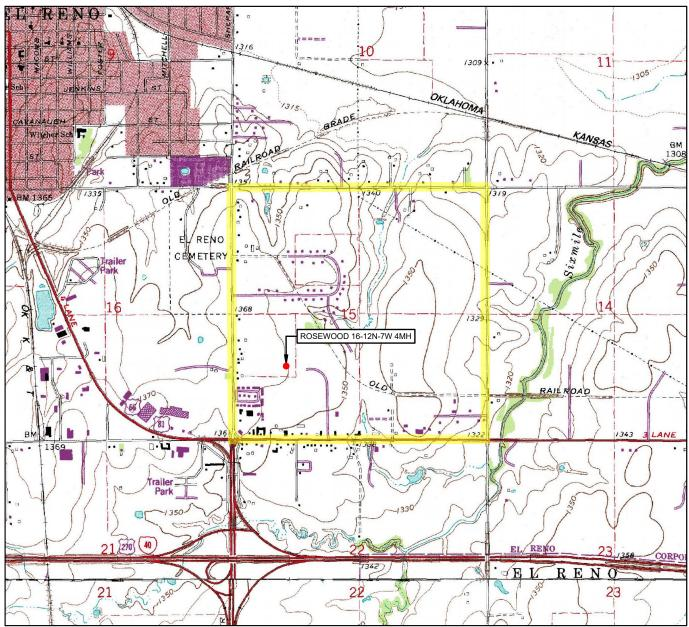
TOPOGRAPHIC LOYALTY INNOVATION LEGACY

NOTES:

ORIGINAL DOCUMENT SIZE: 8.5" X 14"

ALL BEARINGS SHOWN HEREON ARE GRID ACCORDING TO THE RESULTS OF STATIC GPS OBSERVATIONS PROCESSED THROUGH OPUS ON THE CONTROL POINT OCCUPIED WHILE. MEASURING SAID LINES. OPUS RESULTS ARE CORRELATED TO OKLAHOMA, NORTH ZONE, NAD 27 - HORIZONTAL AND THE NATIONAL GEODETIC VERTICAL DATUM OF 1929.
CERTIFICATION IS MADE ONLY TO THE LOCATION OF THIS EASEMENT/LOCATION, IN RELATION TO THE EVIDENCE FOUND DURING A FIELD SURVEY, MADE ON THE GROUND, UNDER MY SUPERVISION, AND USING DOCUMENTATION PROVIDED BY PALOMA OPERATING COMPANY, INC. ONLY UTILITIES/EASEMENTS THAT WERE VISIBLE ON THE DATE OF THIS SURVEY, WITHIN/ADJOINING THIS EASEMENT/LOCATION, HAVE BEEN LOCATED AS SHOWN HEREON OF WHICH I HAVE KNOWLEDGE. THIS CERTIFICATION IS LIMITED TO THOSE PERSONS OR ENTITIES SHOWN ON THE FACE OF THIS PLAT AND IS NON-TRANSFERABLE, AND MADE FOR THIS TRANSACTION ONLY.
LANDING POINT, BOTTOM HOLE, AND DRILL PATH INFORMATION PROVIDED BY OPERATOR AS SHOWN AND ARE NOT SURVEYED LOCATIONS.
THE INFORMATION SHOWN HEREIN IS FOR CONSTRUCTION PURPOSES ONLY

LOCATION & ELEVATION VERIFICATION MAP



 LEASE NAME & WELL NO.
 ROSEWOOD 16-12N-7W 4MH

 SECTION __15 __TWP __12N __RGE __7W __MERIDIAN __I.M.

 COUNTY _____CANADIAN __STATE ___OKLAHOMA

 DESCRIPTION ______1357' __

THIS EASEMENT/SERVITUDE LOCATION SHOWN HEREON HAS BEEN SURVEYED ON THE GROUND UNDER MY SUPERVISION AND PREPARED ACCORDING TO THE EVIDENCE FOUND AT THE TIME OF SURVEY, AND DATA PROVIDED BY PALOMA OPERATING COMPANY, INC.. THIS CERTIFICATION IS MADE AND LIMITED TO THOSE PERSONS OR ENTITIES SHOWN ON THE FACE OF THIS PLAT AND IS NON-TRANSFERABLE. THIS SURVEY IS CERTIFIED FOR THIS TRANSACTION ONLY.

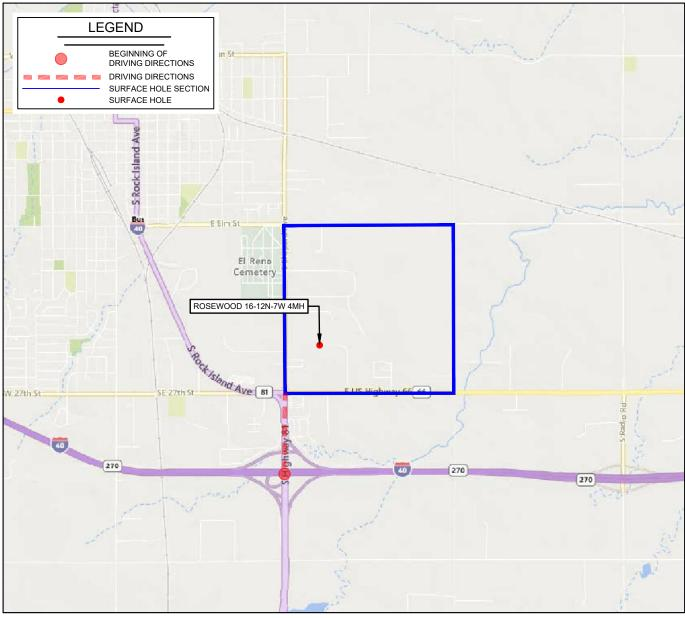
ALL BEARINGS, DISTANCES, AND COORDINATE VALUES CONTAINED HEREON ARE GRID BASED UPON THE OKLAHOMA STATE PLANE COORDINATE SYSTEM, NORTH ZONE OF THE NORTH AMERICAN DATUM 1927, U.S. SURVEY FEET AND THE NATIONAL GEODETIC VERTICAL DATUM OF 1929.





13800 WIRELESS WAY • OKLAHOMA CITY, OKLAHOMA 73134 TELEPHONE: (405) 843-4847 OR (800) 654-3219 CERTIFICATE OF AUTHORIZATION NO. 1292 LS WWW.TOPOGRAPHIC.COM

VICINITY MAP



LEASE NAME & WELL NO. ROSEWOOD 16-12N-7W 4MH

SECTION 15 TWP 12N RGE 7W MERIDIAN I.M.
COUNTY CANADIAN STATE OKLAHOMA

DESCRIPTION 1527' FSL & 1125' FWL

DISTANCE & DIRECTION
FROM THE INTERSECTION OF I-40 & OK-81 GO ±0.5 MI. NORTH TO
THE SOUTHWEST CORNER OF SECTION 15-T12N-R7W.

THIS EASEMENT/SERVITUDE LOCATION SHOWN HEREON HAS BEEN SURVEYED ON THE GROUND UNDER MY SUPERVISION AND PREPARED ACCORDING TO THE EVIDENCE FOUND AT THE TIME OF SURVEY, AND DATA PROVIDED BY PALOMA OPERATING COMPANY, INC.. THIS CERTIFICATION IS MADE AND LIMITED TO THOSE PERSONS OR ENTITIES SHOWN ON THE FACE OF THIS PLAT AND IS NON-TRANSFERABLE. THIS SURVEY IS CERTIFIED FOR THIS TRANSACTION ONLY.

ALL BEARINGS, DISTANCES, AND COORDINATE VALUES CONTAINED HEREON ARE GRID BASED UPON THE OKLAHOMA STATE PLANE COORDINATE SYSTEM, NORTH ZONE OF THE NORTH AMERICAN DATUM 1927, U.S. SURVEY FEET AND THE NATIONAL GEODETIC VERTICAL DATUM OF 1929.





13800 WIRELESS WAY • OKLAHOMA CITY, OKLAHOMA 73134 TELEPHONE: (405) 843-4847 OR (800) 654-3219 CERTIFICATE OF AUTHORIZATION NO. 1292 LS WWW.TOPOGRAPHIC.COM